IMAGE TO IMAGE TRANSLATION VIA

•••••

* * * * * * * * * * * * * * * * *

Ser.







WHAT WE DO

Artificial intelligence and machine learning models Custom web applications and software development Simple, intuitive data visualizations and reports

EXPERIENCE

Army AI Integration Center: Massive online big data and AI platform Phase I and II SBIR/STTRs: Detecting adversarial manipulation of images How We Achieve Success

DIFFERENTIATORS

7 years in business with 6 Phase I and 2 Phase II SBIR/STTRs HUBZone-certified small business

Coast-to-coast presence with client in Industry, Academia, Public Sectors



Image to Image Translation




Satellite patch



Predicted street-view panorama



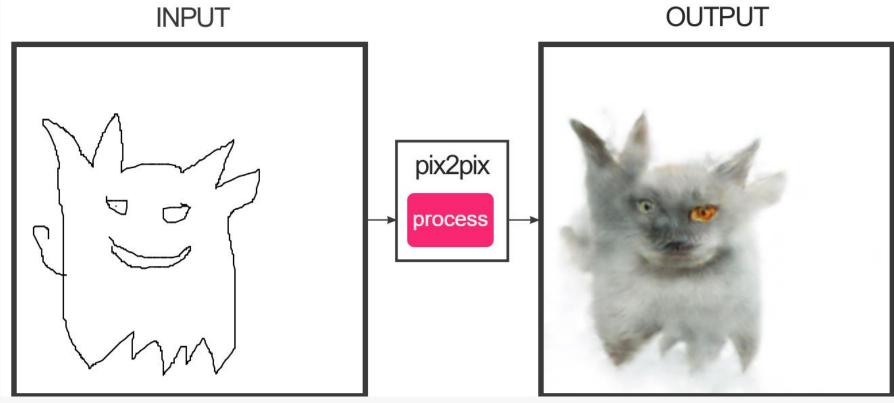
Zebras C Horses







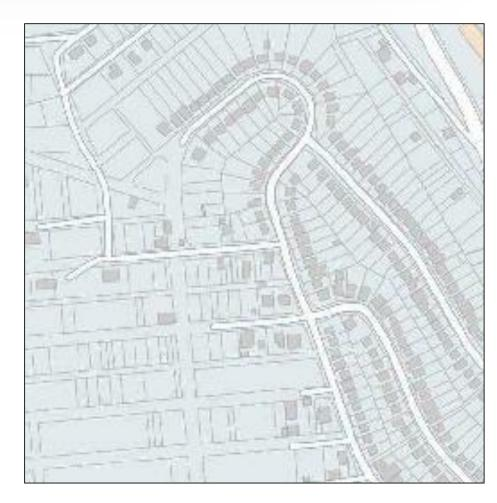




OUTPUT

Air Force Phase II STTR

Map





Map to Satellite Image Translation

Generate realistic satellite images based on maps

Adversarial Network Increases Realism


Discriminator network tries to tell between generated and true images Generator network tries to fool the discriminator

Generated

True

Statistically Accurate Map Generation

You specify what buildings, vehicles, environments you want Our software determines the most accurate way to place them



WRIVA Use Cases

ORIGINAL IMAGE

Map



Satellite



Satellite



Daytime











NEW IMAGE

USE EXAMPLE

Satellite

Мар

Nighttime

Training AI Algorithms Predicting Building Facade from Blueprint

Road Extraction & Route Planning

Predicting Locations of Doors and Windows

Identifying Lit and Unlit Areas





BEN KLINGENSMITH – DATA SCIENTIST

ben@visimo.ai

DR. ALEX MOSKOWITZ – DATA SCIENTIST

alex.m@visimo.ai

ALEX HEIT – VICE PRESIDENT, PARTNERSHIPS & STRATEGY

alex@visimo.ai

Contact Information

VISIMO

400 Main Street, Coraopolis, PA, 15108

info@visimo.ai

SAM UEI: X854ZJDHWHJ5

DUNS: 016990771

CAGE: 8DR24

SBC ID: 001647075

HUBZone Certification Number: 63337

