Areté

PREVAIL (PREDICTIVE VEHICLE ACTIVITY FOR IDENTIFICATION & LOCATION) HAYSTAC LIGHTNING TALK 03.22.2022

Areté POC Dr. Timothy Klein Principal Scientist (256) 715-9572 tklein@arete.com




EXCELLENCE

- An integrated innovation engine that provides exceptional value
- A multi-disciplinary, world-class workforce that solves problems in original ways
- Iterative, rapid prototyping that dramatically reduces development timelines
- Ethical, professional, client focused

CORE COMPETENCIES

- Detecting weak signals in heavy clutter with low false alarms
- Low-SWaP sensors with real-time fusion
- Extracting maximum performance from systems
- Applying interdisciplinary expertise across domains
- Rapid prototyping and production

Discover.



DESCRIPTION

- Employee-owned with small business status
- 350 employees, 75% with advanced degrees
- Nine U.S. Locations: AL, AZ, CA, CO, FL, VA
- 199K square feet of lab/office/ production capacity; ISO 9001:2009, AS9100 Rev C compliant
- > 40 years of government experience

APPROACH

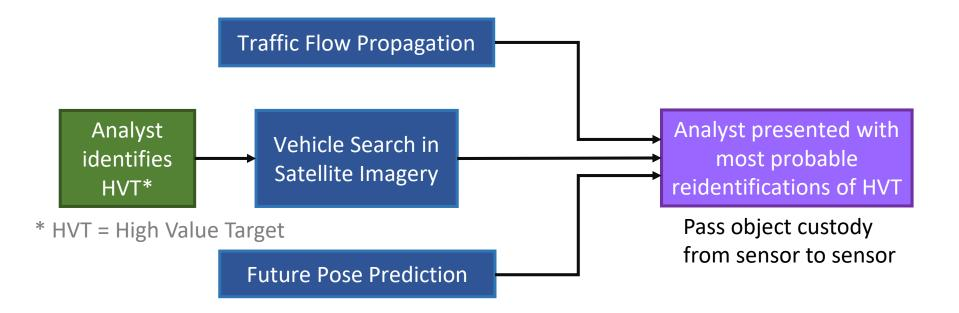
Rapid, creative, end-to-end development

- Discover: A science and technology engine advancing state-of-the-art sensing
- Develop: A responsive collaborator rapidly maturing prototype system solutions for new and existing sensors
- Deliver: Reliable producer of highperformance systems; typically low-SWaP



Areté PreVAIL Components

PreVAIL: Predictive Vehicle Activity for Identification and Location



Reveal subtle, anomalous vehicle behavior across multiple sensors, times and locations



EXAMPLE FROM REAL-TIME DEMO



Areté Step 1: Initial Detection

First positive ID occurs in a traffic camera at 2:21 pm:



We make the assumption that an analyst reidentifies the vehicle in satellite imagery at 3:48 pm:

day1_arete_WV2-1_884



14:21:39


Now search for vehicle in next satellite image 11 seconds later.

This step was performed during the live demo



Areté Steps 2 & 3: Search and prediction

last known location -77.04894715836603/38.88718051920031 at time 1602704893.0 5 detections identified 2 detections identified after fusing with traffic propagation.



This step was performed during the live demo



Areté Step 4: Vehicle identification

Vehicle of interest is positively identified in satellite image at 3:48 pm

Track kinematic metrics allow for interpretation of normal/anomalous behavior

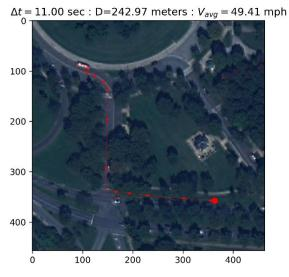


Positive Detection

 $\Delta t = 11.00 \text{ sec}$: D=97.52 meters : $V_{avg} = 19.83 \text{ mph}$



False Alarm



This step was performed during the live demo



Areté Extracting subtle intent

- Social forces model (SFM) quantify track motion based on kinematic equations
- The computed social force parameters are sensitive to anomalous behavior



Areté Conclusions

- Main elements of PreVAIL framework:
 - Traffic Prediction: Predict where future event could occur
 - Pose Prediction: Predict what to look for in the future
 - Metadata kinematics allows separation of normal and anomalous behavior
- Currently have real-time code to maintain custody of vehicles between sensors in demo data collect
- Approach is sensor / modality / object agnostic
- Methodology could be applied to human movement data



THANK YOU

